Welcome Members and Guests



Welcome & Introductions

8/26/2017 Fall Meeting Diann Scott, President

Secretary's Report

Garth Coons

Approval of 6/17/17 Spring Meeting Minutes

Minutes of 6/17/2017 Spring Meeting

- The meeting was called to order by President Diann Scott. Diann introduced West Lakes Association Board Members and Lake Directors.
- Welcome to attending Emergency Management, West Lakes Regional Sewer District and Red Cross volunteers. Thanks to Mother of Mercy Chapel for the use of their facility.
- It was voted to accept the August 27, 2016 Meeting minutes as distributed.
- Jill Becker presented the Treasurer's Report which was approved as noted. Checking balance was \$4,112.66 and Savings balance was \$14,272.13.
- Old Business Information on log jams and fall 2016 river clean-up was given by Diann and Mike Kurtz.
- New Business Diann explained how efforts were made to keep the media attention involved, and contacts to agencies and politicians. Port-a-Pots, Dumpsters. Shower & Laundry, and Red Cross sheltering, feeding, kit distribution was mentioned.
- Red Cross gave some updates on relief efforts and hours of operation.
- West Lakes Regional Sewer District gave an update on sewer conditions, and some future plans.
 Cindy Wick, and District workers were recognized for hard work.
- Diann presented issues such as log jams, tree removal, storm water management and agricultural damage. LARE Grant for sediment removal is possible. Agencies that may be connected with West Lakes issues, will be involved in future meetings and be more focused on action.
- Concerns from attendees were recorded and will be addressed in future meetings.
- Respectfully submitted by Garth Coons, Secretary, 260-466-5601, gcoons3@gmail.com

Treasurer's Report

Jill Becker

Treasurer's Report 8/26/2017

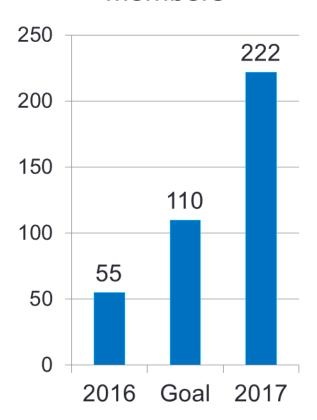
CHECKING			
6/17/2017 <i>Beginning Balance</i> \$4,112.66			
Expenses	River Clean-up	(\$772.27)	
	Port-a-Pots	(\$579.00)	
	General Fund	(\$659.46)	
Deposits	Dues & Donations	\$15,821.31	
8/26/2017	Ending Balance	\$17,923.24	

CHECKING			
6/17/2017 Beginning I	Salance \$14,272.13		
Expenses	\$0.00		
Deposits Dues & Dor	ations \$6,035.00		
8/26/2017 Ending Bald	ance \$19,507.13		

President's Challenge:

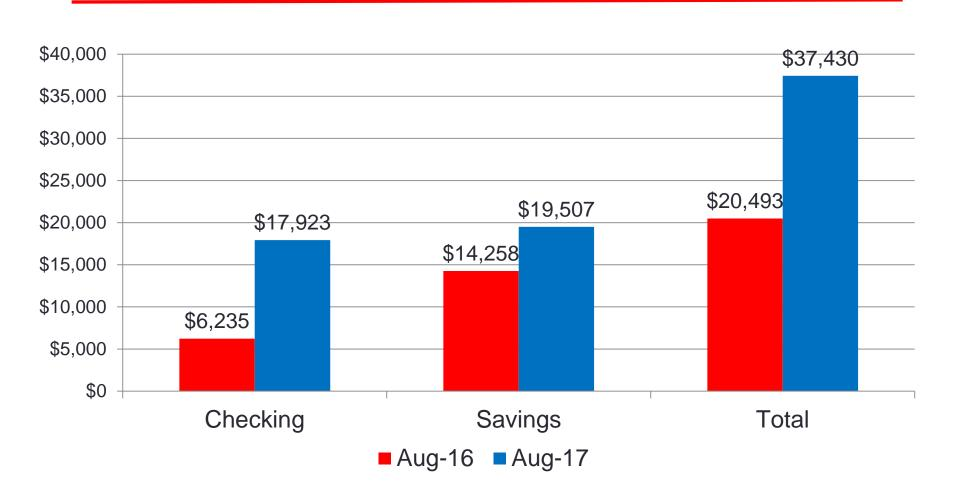
100% Increase membership

Members



2017	Homes	Members	%
Waldron	141	105	74.5%
Steinbarger	94	53	56.4%
Jones	77	30	39.0%
Tamarack	41	11	26.8%
Murray	45	11	24.4%
Shull's	90	12	13.3%
TOTAL	488	222	45.5%

President's Challenge: Benefits of 100% 400% Membership Increase



Extended Memberships





Extended Memberships

LOVE OUR LAKES AND RIVER?

Want to volunteer to help with our river clean-up efforts or donate by becoming an Associate Member of West Lakes Association?











Contact Mike Kurtz to volunteer for River Clean-up at kurtzgun@ligtel.com For more information, please contact Diann Scott, President, 260-273-9441

Please consider becoming a Supporter of the West Lakes Association, complete the form below and return:

WEST LAKES ASSOCIATION ASSOCIATE MEMBER APPLICATION & DONOR FORM

Please fill out this form and make your check payable to West Lakes Association

	_		
lame			
Mailing Address			
Home Phone Number		Cell Number	
Email Address			
•	Associate Member Fee of \$30 oution to River Clean-up Fund TO	TAL ENCLOSED	\$ \$ \$

PLEASE RETURN YOUR CONTRIBUTION FORM AND CHECK by mailing to:
West Lakes Association, ATTN: Jill Becker, Treasurer
0091 Frantz Drive, Wawaka, IN 46794

www.westlakesassociation.com

www.facebook.com/westlakesassociation

Want to volunteer?

Want to donate?

Old Business

Website Update
Aid & Recovery

New Website!! www.westlakesassociation.com

Lots of Information ...

- About
- Officers & Board/Connect
- Rules & Guidelines
- Blog/News
- Lake Status
- Calendar
- Gallery
- Forms
- Maps
- Lake Directories
- Links
- FaceBook

Calendar

July 12 – Agency Action Plans @ Orange Township Fire Dept. 5:30 pm (Open to all) More details in Blog/News

July 18 – Agency Action Plans @ Orange Township Fire Dept. 5:30 pm (Open to all) More details in Blog/News

July 26 – Agency Action Plans @ Orange Township Fire Dept. 5:30 pm (Open to all)

July 29 – River Clean-up. Meet at West Lakes Marina 8:00 AM. More info: kurtzgun@ligtel.com

August 5 – River Clean-up. Meet at West Lakes Marina 8:00 AM. More info: kurtzgun@ligtel.com

August 13 – West Lakes Association River Clean-Up parade entry in Chautauqua Days Parade. More info in Blog/News, West Lakes Facebook, or call 260-273-9441

August 19 – River Clean-up. Meet at West Lakes Marina 8:00 AM. More info: kurtzgun@ligtel.com

August 26 – 2017 Fall Meeting & Potluck @ West Lakes Marina Registration 9:00 am. Meeting 10-12, then potluck. Please bring chairs.

Aid & Recovery





Southern Baptist Disaster Relief

- July 34 mold remediation's and one tear-out
- August 35 mold remediation's
- September I tear-out

Long Term Recovery Group

- Assistance forms due 8/31
- Seeking funds and manpower to rebuild damaged homes

Volunteers

- United Way Day of Caring
- Numerous other volunteers

New Business

New Identity!!



Revealed during Chautaugua Days Parade!!




Show your pride in our community



Communication Improvements with Members

- Email Blasts
- Robo-calls
- Website
- Facebook
 - Reach in excess of 4,000
 - 700+ likes
 - Nearly 800 followers
 - Facebook LIVE
- Tremendous Press Coverage!!
- On-site Information Centers!!



Election of Officers

ODD YEARS - FALL MEETING	2011	2013	2015	2017
Vice President	Rick Smigielski	Rick Smigielski	Elizabeth Graham	Elizabeth Graham
Treasurer	Linda Lichtsinn	Linda Lichtsinn	Jill Becker	Jill Becker
Lake Director - Waldron Lake	Tom Goyings	Tom Goyings	Tom Goyings	Tom Goyings
Lake Director - Steinbarger Lake	Anne Bougher	Anne Bougher	Anne Bougher	Anne Bougher
EVEN YEARS - FALL MEETING	2012	2014	2016	2018
President	Dave Wick	Gordon Anthony	Diann Scott	
Secretary	Diann Scott	Diann Scott	Garth Coons	
Lake Director - Waldron Lake	Joyce Smigielski	Joyce Smigielski	Mike Kurtz	
Lake Director - Tamarack Lake	Pam Frosch	Pam Frosch	Dave Wick	
Lake Director - Jones Lake	Ned Lichtsinn	Ned Lichtsinn	Ned Lichtsinn	
Director at Large - Pat Filler	Mike Harris	Pat Filler	Buzz Junk	

We are becoming a strong organization!

Need volunteers for the following Committees...

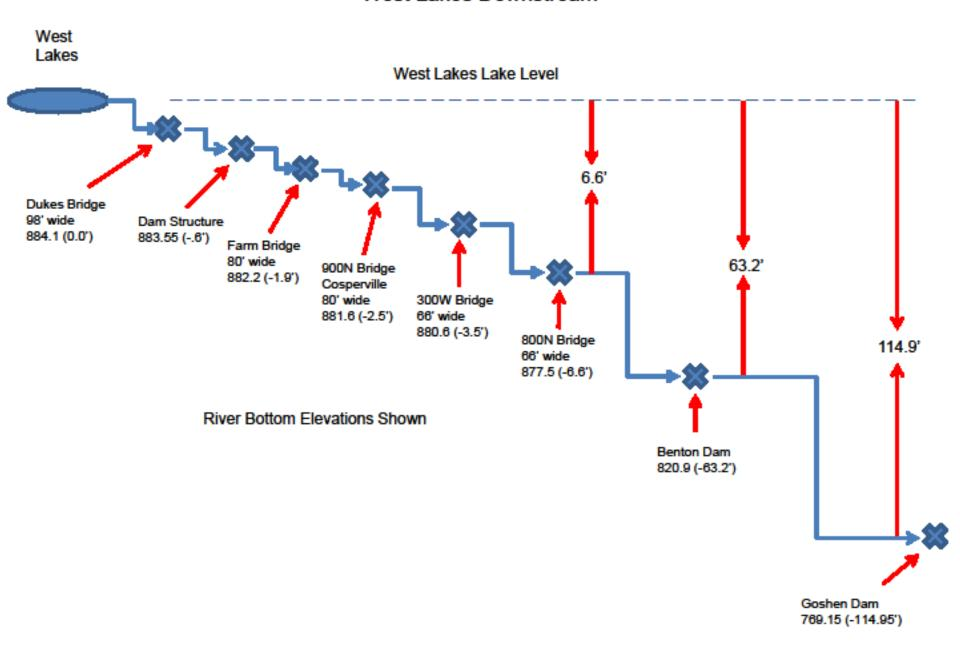
- Fundraising
- By-Laws
- Job Descriptions
- Dam Maintenance
- Lake Usage (Buoys, Speed Enforcement)
- Engagement with Fishing Tournaments

Fall Clean-up Efforts – Mike Kurtz





West Lakes Downstream



Call to Action #1 – July 12th

Organization	Speakers	Contact Information	Time Requested	
Noble County Highway Supervisor	Zach Smith	260-636-2124, ext 6005	5·20 5·15	
Noble County Highway Supervisor	Zacii Sillitii	5:30 - 5:45 60-499-6307 60-499-6307 60-499-6307 60dr@mrbc.org		
Lagranga County Surveyor	Rex Pranger	260-499-6307		
Lagrange County Surveyor	nex Flatiget	rpranger@lagrangecounty.org	5:45 - 6:30	
	Rod Renkenberger, Exec Director	260-499-6307		
River Basin Commissions	Maumee Valley River Basin	rodr@mrbc.org	6:30 - 7:30	
River Basin Commissions	Matt Meersman, Director, St.	260-463-7414	0.30 - 7.30	
	Joseph River Basin Commission	basindirector@macog.com		
Noble County EMA	Mick Newton	260-636-2938, cell 260-347-7378	7:30 - 8:00	
Noble County EMA	IVIICK INEWLOTI	mnewton@nobleco.us	7:30 - 8:00	

167 attendees, plus those watching Facebook Live

Call to Action #2 – July 18th

Organization	Speakers	Contact Information	Time Requested	
Noble County Surveyor	Randy Sexton	260-636-2131, cell 260-349-3553	5:20 6:15	
Noble County Surveyor	Raildy Sextoll	50-636-2131, cell 260-349-3553 sexton@nobleco.us 60-636-2215 cortie@nobleco.us 60-636-7217, cell 260-222-8606 nughes@nobleco.us 60-702-4750 murray57@hotmail.com 74-780-5157 5:30 - 6:15 6:45 - 7:00		
Noble County Building Inspector	Norm Lortie	260-636-2215		
Noble County Building Inspector	North Lorde	nlortie@nobleco.us	6:15 6:15	
Noble County Flood Disin Director	Ken Hughes	260-636-7217, cell 260-222-8606	0.13 - 0.43	
Noble County Flood Plain Director	Kell Hughes	khughes@nobleco.us		
Congressmen lim Penks Office	Paul Lagemann 260-702-4750		6:45 7:00	
Congressman Jim Banks Office	Faul Lagernaini	hmurray57@hotmail.com	5:30 - 6:15 6:15 - 6:45 6:45 - 7:00 7:00 - 7:15 7:15 - 7:45	
Southern Pantist Disaster Police	Denny Smith	574-780-5157	7:00 7:15	
Southern Baptist Disaster Relief	Definity Smith	dennysmithpbc@gmail.com	7.00 - 7.13	
West Lakes Beginnel Sower District	Howard Murray, Board President	260-350-0163	7.15 7.45	
West Lakes Regional Sewer District	hr	hmurray57@hotmail.com	7.13 - 7.43	

154 attendees, plus those watching Facebook Live

Call to Action #3 – July 26th

Organization	Speakers	Contact Information	Time Requested	
Indiana Danautmant of Hamaland Convity	Mary Moran	260-636-2938	5:30 - 6:00	
Indiana Department of Homeland Security	Ivial y Iviol al I	mmoran@dhs.IN.gov	3.30 - 0.00	
Long Torm Posovory Group	David Billows	502-494-8199	6:00 - 6:15	
Long Term Recovery Group	David Billows	d.billows51@gmail.com	0.00 - 0.13	
Noble County Health & Sanitation	Jason Pippenger	260-636-2191, cell 260-564-4898	6:15 -6:30	
Noble County Health & Sanitation	Jason rippenger	jpippenger@nobleco.us	0.13 -0.30	
LARE GRANT	Doug Nusbaum	260-244-6805, ext 239	6:30 - 7:00	
LAKE GRAINT	Doug Nusbaum	dnusbaum@dnr.IN.gov	0.30 - 7.00	
State Representative	Rep. David Ober	317-232-9643		
State Representative	Rep. David Obei	H82@iga.in.gov	7:00 - 7:30	
State Senator	Sen. Susan Glick 260-463-7414		Not Speaking	
State Seliator	Jen. Jusan Girck	senator.glick@iga.in.gov	TVOL Speaking	
Noble County Commissioners	Gary Leatherman, Dave Abbott,	260-636-1290	7:30 - 8:00	
Noble County Commissioners	Dave Dolezal	gleatherman@nobleco.us,	7.30 - 8.00	

147 attendees, plus those watching Facebook Live

USACE Meeting – August 8th

- AM USACE & West Lakes Association Discussion and Site Tour
- PM Multi-Agency Discussions
- Participation was
 Outstanding!! We were
 expecting 9 participants
 and had 31!!

- USACE 5
- DNR 4
- Homeland Security 2
- Noble County 9
- LaGrange County 2
- Senator Glick
- Governor's Office
- Congressman Banks' Office 2
- Maumee River Basin
- St Joseph River Basin
- US Fish & Wildlife
- USGS
- North Branch Flood Commission
- West Lakes Association 2

USACE Meeting – Items for Next Meeting

- 1. Waldron Lake Gage USGS, WLA, Noble County
- 2. Aquatic Vegetation in Transition Area
 - Management of Existing Trees WLA, USFWS, USFS
 - Removal of Vegetation WLA, IDNR
- 3. Assemble Regional Team to Speak on Behalf of Residents SJRBS, Diann Scott, Gene Lightner
- 4. Nutrients and Buffer Strips NRCS, Congressman Banks' Office, WLA, USDA
- 5. Buyouts & Elevation of Homes WLA & Noble County
- 6. Programs & Grants
 - Planning Assistance to States USACE, Noble Cty, WLA, SJRBC
 - List of Grants Opportunities in Silver Jackets Report WLA

Project	Tasks	Project Leader	Agencies Involved
I & WATER OUALITY	Run-off, Tiling, USDA Grants to set aside land, Land Use, River Friendly Farmers, Nutrients & Buffer Strips. Establish baseline measurements and frequency of tests (lake, river), nutrients, fertilizers and chemicals	MICHAEL SCHAEFER	Soil & Water Conservation, USDA, Drainage Boards, DNR, EPA, SJRBC, MRBC
VEGETATION	Identification of native vs invasive plants, LARE Grant, Weed Harvesting,	CINDY VANDERBOSCH	DNR, SJRBC, MRBC, USFW, USFS
SEDIMENT	Understand changes, identify problem areas, LARE Grant	DOUG BORDEN	DNR, USACE, Noble Cty Surveyor
LOG REMOVAL	Evaluate current sitution, LARE Grant, Process to maintain going forward	MIKE KURTZ	DNR, Noble County Surveyor
CONSERVANCY DISTRICT	Evaluate process, establish recommendations, evaluate funding needed	DAVE WINEBRENNER	DNR, Noble County Planning
NOBLE COUNTY LAKES COUNCIL	Review LaGrange & Steuben Councils, Ordinances Needed, Funneling, Flood Plan, Needs Assessment, Structure, etc.	DIANN SCOTT	Noble County Lake Associations, Noble County Commissioners
BRIDGES & ROADS	Make recommendation on items needing attention (1050 raise bridge, elevate concrete walls and approaches)	RUSS LAYMAN	Noble County Highway Dept
LAKE GAGE & PREDICTIVE FLOOD MODELING	Get lake gage back on Waldron lake. Unsteady state modeling.	DAVE WICK	DNR, USGS, USACE
FLOOD PREPAREDNESS	Flood Insurance, Anchor Propane Tanks, Elevate Water Well Heads, WLRSD, Sandbag Storage	BILL VANDERBOSCH	Noble County EMA, WLRSD
HOME ELEVATION ASSESSMENT	Buyouts, Elevation of Homes (how many still need to be raised)	DIANN SCOTT	Noble County, SJRBC, MRBC

Project	Tasks	Project Leader	Agencies Involved
AGRICULTURAL IMPACTS & WATER QUALITY	Run-off, Tiling, USDA Grants to set aside land, Land Use, River Friendly Farmers, Nutrients & Buffer Strips. Establish baseline measurements and frequency of tests (lake, river), nutrients, fertilizers and chemicals	MICHAEL SCHAEFER	Soil & Water Conservation, USDA, Drainage Boards, DNR, EPA, SJRBC, MRBC
VEGETATION	Identification of native vs invasive plants, LARE Grant, Weed Harvesting,	CINDY VANDERBOSCH	DNR, SJRBC, MRBC, USFW, USFS
SEDIMENT	Understand changes, identify problem areas, LARE Grant	DOUG BORDEN	DNR, USACE, Noble Cty Surveyor
LOG REMOVAL	Evaluate current sitution, LARE Grant, Process to maintain going forward	MIKE KURTZ	DNR, Noble County Surveyor
CONSERVANCY DISTRICT	Evaluate process, establish recommendations, evaluate funding needed	DAVE WINEBRENNER	DNR, Noble County Planning
NOBLE COUNTY LAKES COUNCIL	Review LaGrange & Steuben Councils, Ordinances Needed, Funneling, Flood Plan, Needs Assessment, Structure, etc.	DIANN SCOTT	Noble County Lake Associations, Noble County Commissioners
BRIDGES & ROADS	Make recommendation on items needing attention (1050 raise bridge, elevate concrete walls and approaches)	RUSS LAYMAN	Noble County Highway Dept
LAKE GAGE & PREDICTIVE FLOOD MODELING	Get lake gage back on Waldron lake. Unsteady state modeling.	DAVE WICK	DNR, USGS, USACE
FLOOD PREPAREDNESS	Flood Insurance, Anchor Propane Tanks, Elevate Water Well Heads, WLRSD, Sandbag Storage	BILL VANDERBOSCH	Noble County EMA, WLRSD
HOME ELEVATION ASSESSMENT	Buyouts, Elevation of Homes (how many still need to be raised)	DIANN SCOTT	Noble County, SJRBC, MRBC

Project	Tasks	Project Leader	Agencies Involved
AGRICULTURAL IMPACTS & WATER QUALITY	Run-off, Tiling, USDA Grants to set aside land, Land Use, River Friendly Farmers, Nutrients & Buffer Strips. Establish baseline measurements	MICHAEL SCHAEFER	Soil & Water Conservation, USDA, Drainage Boards, DNR,
& WATER QUALITY	and frequency of tests (lake, river), nutrients, fertilizers and chemicals		EPA, SJRBC, MRBC
VEGETATION	Identification of native vs invasive plants, LARE Grant, Weed Harvesting,	CINDY VANDERBOSCH	DNR, SJRBC, MRBC, USFW, USFS
SEDIMENT	Understand changes, identify problem areas, LARE Grant	DOUG BORDEN	DNR, USACE, Noble Cty Surveyor
LOG REMOVAL	Evaluate current sitution, LARE Grant, Process to maintain going forward	MIKE KURTZ	DNR, Noble County Surveyor
CONSERVANCY DISTRICT	Evaluate process, establish recommendations, evaluate funding needed	DAVE WINEBRENNER	DNR, Noble County Planning
NOBLE COUNTY LAKES COUNCIL	Review LaGrange & Steuben Councils, Ordinances Needed, Funneling, Flood Plan, Needs Assessment, Structure, etc.	DIANN SCOTT	Noble County Lake Associations, Noble County Commissioners
BRIDGES & ROADS	Make recommendation on items needing attention (1050 raise bridge, elevate concrete walls and approaches)	RUSS LAYMAN	Noble County Highway Dept
LAKE GAGE & PREDICTIVE FLOOD MODELING	Get lake gage back on Waldron lake. Unsteady state modeling.	DAVE WICK	DNR, USGS, USACE
FLOOD PREPAREDNESS	Flood Insurance, Anchor Propane Tanks, Elevate Water Well Heads, WLRSD, Sandbag Storage	BILL VANDERBOSCH	Noble County EMA, WLRSD
HOME ELEVATION ASSESSMENT	Buyouts, Elevation of Homes (how many still need to be raised)	DIANN SCOTT	Noble County, SJRBC, MRBC

Project	Tasks	Project Leader	Agencies Involved
AGRICULTURAL IMPACTS	Run-off, Tiling, USDA Grants to set aside land, Land Use, River Friendly		Soil & Water Conservation,
& WATER QUALITY	Farmers, Nutrients & Buffer Strips. Establish baseline measurements		USDA, Drainage Boards, DNR,
,	and frequency of tests (lake, river), nutrients, fertilizers and chemicals		EPA, SJRBC, MRBC
VEGETATION	Identification of native vs invasive plants, LARE Grant, Weed Harvesting,	CINDY VANDERBOSCH	DNR, SJRBC, MRBC, USFW, USFS
SEDIMENT	Understand changes, identify problem areas, LARE Grant	DOUG BORDEN	DNR, USACE, Noble Cty Surveyor
LOG REMOVAL	Evaluate current sitution, LARE Grant, Process to maintain going forward	MIKE KURTZ	DNR, Noble County Surveyor
CONSERVANCY DISTRICT	Evaluate process, establish recommendations, evaluate funding needed	DAVE WINEBRENNER	DNR, Noble County Planning
NOBLE COUNTY LAKES	Review LaGrange & Steuben Councils, Ordinances Needed, Funneling,	DIANNI CCOTT	Noble County Lake Associations,
COUNCIL	Flood Plan, Needs Assessment, Structure, etc.	DIANN SCOTT	Noble County Commissioners
BRIDGES & ROADS	Make recommendation on items needing attention (1050 raise bridge, elevate concrete walls and approaches)	RUSS LAYMAN	Noble County Highway Dept
LAKE GAGE & PREDICTIVE FLOOD MODELING	Get lake gage back on Waldron lake. Unsteady state modeling.	DAVE WICK	DNR, USGS, USACE
FLOOD PREPAREDNESS	Flood Insurance, Anchor Propane Tanks, Elevate Water Well Heads, WLRSD, Sandbag Storage	BILL VANDERBOSCH	Noble County EMA, WLRSD
HOME ELEVATION ASSESSMENT	Buyouts, Elevation of Homes (how many still need to be raised)	DIANN SCOTT	Noble County, SJRBC, MRBC

Project	Tasks	Project Leader	Agencies Involved
& WATER QUALITY	Run-off, Tiling, USDA Grants to set aside land, Land Use, River Friendly		Soil & Water Conservation,
	Farmers, Nutrients & Buffer Strips. Establish baseline measurements	MICHAEL SCHAEFER	USDA, Drainage Boards, DNR,
	and frequency of tests (lake, river), nutrients, fertilizers and chemicals		EPA, SJRBC, MRBC
VEGETATION	Identification of native vs invasive plants, LARE Grant, Weed Harvesting,	CINDY VANDERBOSCH	DNR, SJRBC, MRBC, USFW, USFS
SEDIMENT	Understand changes, identify problem areas, LARE Grant	DOUG BORDEN	DNR, USACE, Noble Cty Surveyor
LOG REMOVAL	Evaluate current sitution, LARE Grant, Process to maintain going forward	MIKE KURTZ	DNR, Noble County Surveyor
CONSERVANCY	Evaluate process, establish recommendations, evaluate funding people	DAVE WINEBRENNER	DNR, Noble County Planning
DISTRICT	Evaluate process, establish recommendations, evaluate funding needed		
NOBLE COUNTY LAKES	Review LaGrange & Steuben Councils, Ordinances Needed, Funneling,	DIANN SCOTT	Noble County Lake Associations,
COUNCIL	Flood Plan, Needs Assessment, Structure, etc.	DIANN SCOTT	Noble County Commissioners
BRIDGES & ROADS	Make recommendation on items needing attention (1050 raise bridge,	RUSS LAYMAN	Noble County Highway Dept
	elevate concrete walls and approaches)		Trosic County The Intra y Dept
LAKE GAGE & PREDICTIVE	Get lake gage back on Waldron lake. Unsteady state modeling.	DAVE WICK	DNR, USGS, USACE
FLOOD MODELING	det lake gage back on Walar on lake. Onsteady state modeling.	DATE WICK	51111, 63-63, 63/16L
FLOOD PREPAREDNESS	Flood Insurance, Anchor Propane Tanks, Elevate Water Well Heads,	BILL VANDERBOSCH	Noble County EMA, WLRSD
	WLRSD, Sandbag Storage	DILL VANDLINDOSCII	INODIC COUNTY LIVIA, WEND
HOME ELEVATION	Buyouts, Elevation of Homes (how many still need to be raised)	DIANN SCOTT	Noble County, SJRBC, MRBC
ASSESSMENT	buyous, Elevation of Homes (now many still need to be fuscu)	DIAMIN SCOTT	Trobic County, Sinde, Winde

Project	Tasks	Project Leader	Agencies Involved
& WATER QUALITY	Run-off, Tiling, USDA Grants to set aside land, Land Use, River Friendly		Soil & Water Conservation,
	Farmers, Nutrients & Buffer Strips. Establish baseline measurements	MICHAEL SCHAEFER	USDA, Drainage Boards, DNR,
	and frequency of tests (lake, river), nutrients, fertilizers and chemicals		EPA, SJRBC, MRBC
VEGETATION	Identification of native vs invasive plants, LARE Grant, Weed Harvesting,	CINDY VANDERBOSCH	DNR, SJRBC, MRBC, USFW, USFS
SEDIMENT	Understand changes, identify problem areas, LARE Grant	DOUG BORDEN	DNR, USACE, Noble Cty Surveyor
LOG REMOVAL	Evaluate current sitution, LARE Grant, Process to maintain going forward	MIKE KURTZ	DNR, Noble County Surveyor
CONSERVANCY	Evaluate process, establish recommendations, evaluate funding peeded	DAVE WINEBRENNER	DNR, Noble County Planning
DISTRICT	Evaluate process, establish recommendations, evaluate funding needed		
NOBLE COUNTY LAKES	Review LaGrange & Steuben Councils, Ordinances Needed, Funneling,	DIANNI COTT	Noble County Lake Associations,
COUNCIL	Flood Plan, Needs Assessment, Structure, etc.	DIANN SCOTT	Noble County Commissioners
BRIDGES & ROADS	Make recommendation on items needing attention (1050 raise bridge,	RUSS LAYMAN	Noble County Highway Dept
DRIDGES & ROADS	elevate concrete walls and approaches)		Troble County Themay Dept
LAKE GAGE & PREDICTIVE	Get lake gage back on Waldron lake. Unsteady state modeling.	DAVE WICK	DNR, USGS, USACE
FLOOD MODELING	det lake gage back on Waldromake. Onsteady state modeling.	DAVE WICK	DIVIT, 0303, 03ACL
FLOOD PREPAREDNESS	Flood Insurance, Anchor Propane Tanks, Elevate Water Well Heads,	BILL VANDERBOSCH	Noble County EMA, WLRSD
	WLRSD, Sandbag Storage	DILL VANDLINDOSCII	INODIC COUNTY LIVIA, WENDD
HOME ELEVATION	Buyouts, Elevation of Homes (how many still need to be raised)	DIANN SCOTT	Noble County, SJRBC, MRBC
ASSESSMENT	buyouts, Elevation of Homes (now many still need to be raised)	DIAMIN SCOTT	inobic county, sinde, winde

Project	Tasks	Project Leader	Agencies Involved
& WATER QUALITY	Run-off, Tiling, USDA Grants to set aside land, Land Use, River Friendly		Soil & Water Conservation,
	Farmers, Nutrients & Buffer Strips. Establish baseline measurements	MICHAEL SCHAEFER	USDA, Drainage Boards, DNR,
	and frequency of tests (lake, river), nutrients, fertilizers and chemicals		EPA, SJRBC, MRBC
VEGETATION	Identification of native vs invasive plants, LARE Grant, Weed Harvesting,	CINDY VANDERBOSCH	DNR, SJRBC, MRBC, USFW, USFS
SEDIMENT	Understand changes, identify problem areas, LARE Grant	DOUG BORDEN	DNR, USACE, Noble Cty Surveyor
LOG REMOVAL	Evaluate current sitution, LARE Grant, Process to maintain going forward	MIKE KURTZ	DNR, Noble County Surveyor
CONSERVANCY	Evaluate process, establish recommendations, evaluate funding needed	DAVE WINEDDENINED	DNR, Noble County Planning
DISTRICT	Evaluate process, establish recommendations, evaluate runding needed	DAVE WINEBRENNER	
NOBLE COUNTY LAKES	Review LaGrange & Steuben Councils, Ordinances Needed, Funneling,	DIANNI SCOTT	Noble County Lake Associations,
COUNCIL	Flood Plan, Needs Assessment, Structure, etc.	DIANN SCOTT	Noble County Commissioners
BRIDGES & ROADS	Make recommendation on items needing attention (1050 raise bridge, elevate concrete walls and approaches)	RUSS LAYMAN	Noble County Highway Dept
LAKE GAGE & PREDICTIVE FLOOD MODELING	Get lake gage back on Waldron lake. Unsteady state modeling.	DAVE WICK	DNR, USGS, USACE
FLOOD PREPAREDNESS	Flood Insurance, Anchor Propane Tanks, Elevate Water Well Heads,		
	WLRSD, Sandbag Storage	BILL VANDERBOSCH	Noble County EMA, WLRSD
HOME ELEVATION ASSESSMENT	Buyouts, Elevation of Homes (how many still need to be raised)	DIANN SCOTT	Noble County, SJRBC, MRBC

Project	Tasks	Project Leader	Agencies Involved
& WATER QUALITY	Run-off, Tiling, USDA Grants to set aside land, Land Use, River Friendly		Soil & Water Conservation,
	Farmers, Nutrients & Buffer Strips. Establish baseline measurements	MICHAEL SCHAEFER	USDA, Drainage Boards, DNR,
	and frequency of tests (lake, river), nutrients, fertilizers and chemicals		EPA, SJRBC, MRBC
VEGETATION	Identification of native vs invasive plants, LARE Grant, Weed Harvesting,	CINDY VANDERBOSCH	DNR, SJRBC, MRBC, USFW, USFS
SEDIMENT	Understand changes, identify problem areas, LARE Grant	DOUG BORDEN	DNR, USACE, Noble Cty Surveyor
LOG REMOVAL	Evaluate current sitution, LARE Grant, Process to maintain going forward	MIKE KURTZ	DNR, Noble County Surveyor
CONSERVANCY	Evaluate process, establish recommendations, evaluate funding needed	DAVE WINEDDENINED	DNR, Noble County Planning
DISTRICT	Evaluate process, establish recommendations, evaluate runding needed	DAVE WINEBRENNER	
NOBLE COUNTY LAKES	Review LaGrange & Steuben Councils, Ordinances Needed, Funneling,	DIANN SCOTT	Noble County Lake Associations,
COUNCIL	Flood Plan, Needs Assessment, Structure, etc.	DIANN SCOTT	Noble County Commissioners
BRIDGES & ROADS	Make recommendation on items needing attention (1050 raise bridge,	RUSS LAYMAN	Noble County Highway Dept
	elevate concrete walls and approaches)		
LAKE GAGE & PREDICTIVE	Get lake gage back on Waldron lake. Unsteady state modeling.	DAVE WICK	DNR, USGS, USACE
FLOOD MODELING	0.0000000000000000000000000000000000000	2111211161	
FLOOD PREPAREDNESS	Flood Insurance, Anchor Propane Tanks, Elevate Water Well Heads,	BILL VANDERBOSCH	Noble County EMA, WLRSD
	WLRSD, Sandbag Storage	DILL VARIDLINGOSCII	THOSE COUNTY EIRIN, WEIGOD
HOME ELEVATION ASSESSMENT	Buyouts, Elevation of Homes (how many still need to be raised)	DIANN SCOTT	Noble County, SJRBC, MRBC

Project	Tasks	Project Leader	Agencies Involved
& WATER QUALITY	Run-off, Tiling, USDA Grants to set aside land, Land Use, River Friendly		Soil & Water Conservation,
	Farmers, Nutrients & Buffer Strips. Establish baseline measurements	MICHAEL SCHAEFER	USDA, Drainage Boards, DNR,
	and frequency of tests (lake, river), nutrients, fertilizers and chemicals		EPA, SJRBC, MRBC
VEGETATION	Identification of native vs invasive plants, LARE Grant, Weed Harvesting,	CINDY VANDERBOSCH	DNR, SJRBC, MRBC, USFW, USFS
SEDIMENT	Understand changes, identify problem areas, LARE Grant	DOUG BORDEN	DNR, USACE, Noble Cty Surveyor
LOG REMOVAL	Evaluate current sitution, LARE Grant, Process to maintain going forward	MIKE KURTZ	DNR, Noble County Surveyor
CONSERVANCY DISTRICT	Evaluate process, establish recommendations, evaluate funding needed	DAVE WINEBRENNER	DNR, Noble County Planning
	Deview La Cranga & Stavilana Councila Ordinamana Naceded Franchisa		Nahla Carrett Laka Associations
	Review LaGrange & Steuben Councils, Ordinances Needed, Funneling,	DIANN SCOTT	Noble County Lake Associations,
COUNCIL	Flood Plan, Needs Assessment, Structure, etc.		Noble County Commissioners
BRIDGES & ROADS	Make recommendation on items needing attention (1050 raise bridge, elevate concrete walls and approaches)	RUSS LAYMAN	Noble County Highway Dept
LAKE GAGE & PREDICTIVE	Get lake gage back on Waldron lake. Unsteady state modeling.	DAVE WICK	DNR, USGS, USACE
FLOOD PREPAREDNESS	Flood Insurance, Anchor Propane Tanks, Elevate Water Well Heads, WLRSD, Sandbag Storage	BILL VANDERBOSCH	Noble County EMA, WLRSD
HOME ELEVATION ASSESSMENT	Buyouts, Elevation of Homes (how many still need to be raised)	DIANN SCOTT	Noble County, SJRBC, MRBC

Project	Tasks	Project Leader	Agencies Involved
& WATER QUALITY	Run-off, Tiling, USDA Grants to set aside land, Land Use, River Friendly		Soil & Water Conservation,
	Farmers, Nutrients & Buffer Strips. Establish baseline measurements	MICHAEL SCHAEFER	USDA, Drainage Boards, DNR,
	and frequency of tests (lake, river), nutrients, fertilizers and chemicals		EPA, SJRBC, MRBC
VEGETATION	Identification of native vs invasive plants, LARE Grant, Weed Harvesting,	CINDY VANDERBOSCH	DNR, SJRBC, MRBC, USFW, USFS
SEDIMENT	Understand changes, identify problem areas, LARE Grant	DOUG BORDEN	DNR, USACE, Noble Cty Surveyor
LOG REMOVAL	Evaluate current sitution, LARE Grant, Process to maintain going forward	MIKE KURTZ	DNR, Noble County Surveyor
CONSERVANCY	Evaluate process, establish recommendations, evaluate funding people	DAVE WINEDDENINED	DNR, Noble County Planning
DISTRICT	Evaluate process, establish recommendations, evaluate funding needed	DAVE WINEBKENNEK	
NOBLE COUNTY LAKES	Review LaGrange & Steuben Councils, Ordinances Needed, Funneling,	DIANNI CCOTT	Noble County Lake Associations,
COUNCIL	Flood Plan, Needs Assessment, Structure, etc.	DIANN SCOTT	Noble County Commissioners
BRIDGES & ROADS	Make recommendation on items needing attention (1050 raise bridge,	RUSS LAYMAN	Noble County Highway Dept
	elevate concrete walls and approaches)		Troole county mgmray Dept
LAKE GAGE & PREDICTIVE	Get lake gage back on Waldron lake. Unsteady state modeling.	DAVE WICK	DNR, USGS, USACE
FLOOD MODELING	occiding Sugar Such Oil Waldi Sirilakei. Sirilakei Siril	DATE WICK	57111, 65 65, 65716 <u>2</u>
FLOOD PREPAREDNESS	Flood Insurance, Anchor Propane Tanks, Elevate Water Well Heads,	BILL VANDERBOSCH	Noble County EMA, WLRSD
	WLRSD, Sandbag Storage	DILL VANDLINDOSCII	INODIC COUNTY LIVIA, WENDD
HOME ELEVATION	Buyouts, Elevation of Homes (how many still need to be raised)	DIANN SCOTT	Noble County, SJRBC, MRBC
ASSESSMENT	buyouts, Lievation of Hollies (now many still need to be faised)	DIAININ SCOTT	ivobic county, sinde, winde

We are strong, resilient and focused



- Dedicated Project Leaders
- Volunteer Team Members
- Progress will be Tracked
- Accountability Back to Membership

Closing Comments

- Comments from Members
- How many new members did we get today?
- Let's eat and get to know more of our neighbors!!